

NEVADA SUNRISE GOLD CORPORATION

April 28, 2021 TSX Venture Exchange: NEV

Nevada Sunrise Reports 1.77 Grams/Tonne Gold Over 25.3 Metres and 3.81 Grams/Tonne Gold Over 11.6 Metres, Including 11.3 Grams/Tonne Gold Over 2.9 Metres at the Kinsley Mountain Gold Project, Nevada

Vancouver, British Columbia, April 28, 2021: Nevada Sunrise Gold Corp. ("Nevada Sunrise", or the "Company") (TSXV: NEV) is pleased to report that its joint venture partner, New Placer Dome Gold Corp. ("New Placer Dome") (TSXV: NGLD) has provided assay results for the final thirteen drill holes completed during 2020 at the Kinsley Mountain Gold Project ("Kinsley Mountain") located near Wendover, Nevada. Nevada Sunrise holds a 20.01% interest in the Kinsley Mountain joint venture, with New Placer Dome, as operator, holding a 79.99% interest.

The 2020 Kinsley Mountain reverse circulation ("RC") and diamond drill campaign was completed in November 2020 and comprised **49 drill holes totaling 17,970 metres (58,957 feet)** testing five target areas within the greater resource area, which consisted of 39 RC holes for 13,610 metres (44,652 feet) and 10 diamond drill holes for 4,360 metres (14,305 feet), with 3 holes abandoned and re-drilled from the same locations. New Placer Dome reports that results of the 2020 drilling warrant further drilling in 2021 to build on multiple new discoveries and potentially increase the current indicated and inferred resources at the Western Flank Zone, Main Pit North Oxide and Secret Spot targets.

Drilling at the Secret Spot has yielded a new discovery of near-surface oxide gold mineralization, in addition to new, deeper high-grade sulphide gold intercepts. Diamond drill hole KMD20-006 testing across the Transverse fault intersected a total of four separate mineralized intervals, including multiple oxide gold zones from surface within Dunderberg shale and the highest-grade interval to date within the Secret Canyon shale at the Secret Spot.

Highlights include:

- 1.76 grams/tonne gold ("g/t Au") (oxide) over 18.9 metres ("m") from surface, including 4.46 g/t Au (oxide) over 6.1 m in KMD20-006 at Secret Spot (Figure 1, and Table 1);
- 3.81 g/t Au (sulphide) over 11.6 m from 486.2 m to 497.7 m, including 11.3 g/t Au (sulphide) over 2.9 m in KMD20-006 at Secret Spot (Figure 2);
- 1.77 g/t Au gold (oxide) over 25.3 m, including 2.75 g/t Au over 10.1 m in KMD20-07B at Secret Spot (Figure 1);
- 0.79 g/t Au (oxide) over 39.8 m in KMD20-008 at Secret Spot (Figure 1);
- 0.53 g/t Au (sulphide) over 19.8 m in KMD20-003 at the Western Flank Zone (Figure 3);
- 0.64 g/t Au (oxide) over 10.7 m in KMR20-029 at the Main Pit North shallow oxide target (Figure 4).

Kinsley Mountain Gold Project 2020 Drill Hole Results Overview

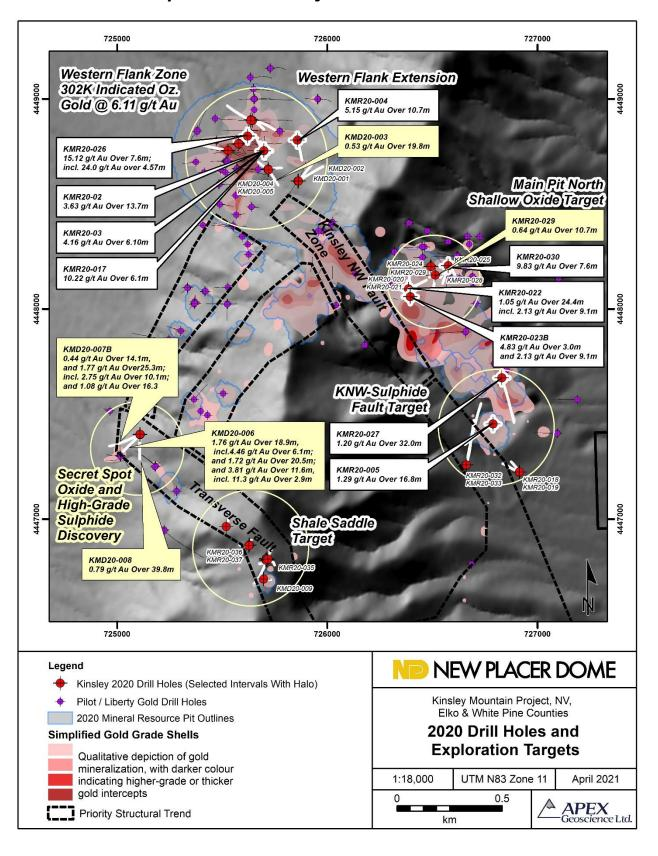
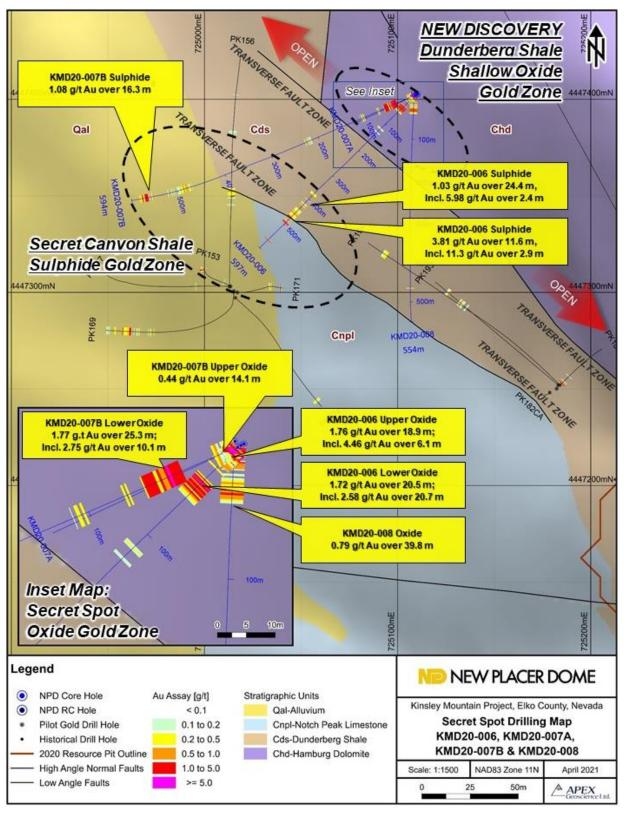


Figure 1. Secret Spot Target Drill Plan KMD20-006 / KMD20-007B / KMD20-08



Key Points:

- New Discovery at Secret Spot includes multiple at or near surface Dunderberg shalehosted oxide gold drill intercepts that warrant follow-up drilling;
- Secret Canyon shale gold (sulphide) intercepts within KMD20-006 represent the highest-grade interval to date at Secret Spot; illustrating the potential of the Secret Spot target to yield high grade gold mineralization similar in tenor to the Western Flank Zone resource located 1.5 kilometres to the north;
- At Western Flank, discovery of a broad zone of within-pit Hamburg limestone-hosted gold (sulphide) mineralization within drill hole KMD20-003 on the southeast margin of the resource is open to expansion in all directions.

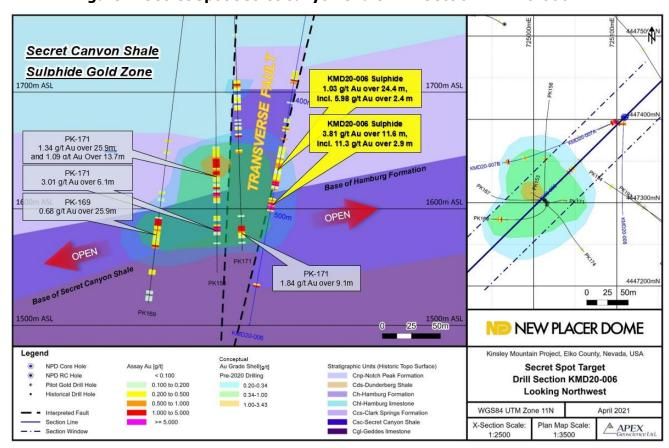


Figure 2. Secret Spot Secret Canyon Shale Drill Section KMD20-006

KMR20-003 0.53 g/t Au oxide over 19.8 m **403** 444880 KMR20-002 KMR20-016 1900m ASL 4448700ml MD20-004 4448500ml Western Flank Zone 1700m ASL 302,000 Indicated Oz. 50 100m Gold @ 6.11 g/t Au NEW PLACER DOME Kinsley Mountain Project, Elko County, Nevada, USA Conceptual Au Grade Shell [g/t] Pre-2020 Drilling 0.20-0.34 Assay Au [g/t] < 0.100 West Flank NPD RC Hole Cnp-Notch Peak Formation Drill Section KMD20-003 & KMD20-005 Pilot Gold Hole 0.100 to 0.200 Cds-Dunderberg Shale Historic Hole

2020 Resource Pit Outline

Current Topographic Surface

Section Line 0.200 to 0.500 0.500 to 1.000 Ch-Hamburg Formation Chl-Hamburg limestone 0.34-1.00 Looking Northeast (4448650mN) 1.00-1.71 WGS84 UTM Zone 11N 1.000 to 5.000 Ccs-Clark Springs Formation April 2021 Csc-Secret Canyon Shale
Cgl-Geddes limestone >= 5.000 3.43-17.1 X-Section Scale: Plan Map Scale >17.1 APEX

Figure 3. Western Flank Zone Drill Section KMD20-003



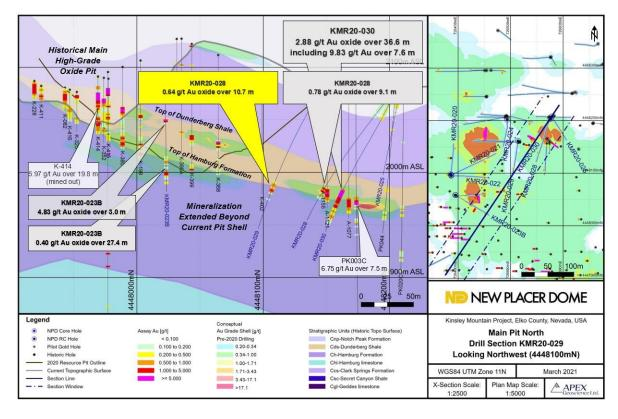


Table 1. Kinsley Mountain Gold Project - 2020 Significant Drill Intercepts

Hole ID (dip/azimuth) (degrees)	Released	Zone	From (m)	To (m)	Interval (m) ¹	Au (g/t)*	CN Soluble Au Recovery**
KMD20-003 (-75/147)		Western Flank	189.3	209.1	19.8	0.53	Sulphide
KMD20-006 (-77/225)		Secret Spot Dunderberg Shale	0.0	18.9	18.9	1.76	79%
including			1.5	7.62	6.1	4.46	93%
and			35.0	55.5	20.5	1.72	91%
including			38.1	48.8	10.7	2.58	92%
and		Secret Spot Secret Canyon Shale	451.1	475.5	24.4	1.03	Sulphide
including			473.0	475.5	2.4	5.98	Sulphide
and	28-April- 2021		486.2	497.7	11.6	3.81	Sulphide
including			493.5	496.4	2.9	11.3	Sulphide
KMD20-007B (-73/247)	News Release	Secret Spot Dunderberg Shale	2.8	16.9	14.1	0.44	78%
and	Keieuse		38.1	63.4	25.3	1.77	86%
including			38.1	48.2	10.1	2.75	93%
and		Secret Spot Secret Canyon Shale	560.8	577.2	16.3	1.08	Sulphide
KMD20-008 (-76/184)		Secret Spot Dunderberg Shale	2.7	42.5	39.8	0.80	79%
KMR20-029 (-61/187)		Main Pit North Oxide	105.2	115.8	10.7	0.64	64%
KMR20-030 (-65/216)	6-Apr-2021	Main Pit North Oxide Target	108.2	144.8	36.6	2.88	84%
including			109.7	117.4	7.6	9.83	88%
KMR20-021 (-57/064)			137.2	152.4	15.2	0.77	61%
KMR20-022 (-57/064)			149.4	173.7	24.4	1.05	91%
including			152.4	161.5	9.1	2.13	96%
KMR20-023B (-66/123)			108.2	111.3	3.1	4.83	100%
and			147.8	175.3	27.4	0.40	75%
KMR20-028 (-56/209)			117.4	126.5	9.1	0.78	62%
KMR20-027 (-61/164)		KNW- Sulphide Fault	35.1	67.1	32.0	1.20	Sulphide
including			64.0	67.1	3.1	5.81	
KMR20-026 (-90)	23-Mar- 2021	Western Flank	135.6	141.7	6.1	9.08	Sulphide
and			199.6	207.3	7.6	15.1	
including			199.6	204.2	4.6	24.1	
KMR20-002 (-82/314)			300.2	339.9	39.6	1.78	74%
including			310.9	324.6	13.7	3.63	83%
KMR20-003 (-70/314)			362.7	378.0	15.2	2.51	C., la l- : J -
including			362.7	368.8	6.1	4.16	Sulphide
KMR20-004 (-68/160)	11-Jan-2021		260.6	271.3	10.7	5.15	69%

KMR20-004 (-68/160)		Western Flank Extension	260.6	271.3	10.7	5.15	69%
including			265.2	269.8	4.6	8.12	74%
KMR20-007 (-75/280)		Western Flank	283.5	289.6	6.1	1.15	Sulphide
KMR20-008 (-83/305)			294.1	300.2	6.1	4.83	Sulphide
and			310.9	318.5	7.6	3.07	Sulphide
KMR20-009 (-70/110)			283.5	295.7	12.2	1.74	Sulphide
KMR20-016 (-85/235)			309.4	330.7	21.3	3.38	73%
including			317.0	323.1	6.1	5.78	100%
KMR20-017 (-75/320)			320.0	358.1	38.1	2.63	Sulphide
including			326.1	332.2	6.1	10.2	Sulphide

*True widths of the mineralized intervals are interpreted to be between 60-90% of the reported lengths.

*Drill composites were calculated using a minimum cut-off of 0.20 g/t gold.

**"Sulphide" defined as CN soluble gold recovery of <50%

Drill holes KMD20-001 (-70/060), KMD20-002 (-72/037), KMD20-004 (-78/083), and KMD20-005 (-80/083) targeting the Western Flank Extension did not intersect significant mineralization. Drill holes KMR20-035 (-80/122), KMR20-036 (-85/020), and KMR20-037 (-82/250) targeting the Transverse fault at Shale Saddle also did not intersect significant mineralization.

Methodology and QA/QC

Assaying was performed by ALS Global ("ALS"), of Vancouver Canada. ALS is an ISO-IEC 17025:2017 and ISO 9001:2015 accredited analytical laboratory that is independent of New Placer Dome, Nevada Sunrise, and their respective Qualified Persons. RC drill samples were subject to crushing to a minimum of 70% passing 2 mm, followed by pulverizing of a 250-gram split to 85% passing 75 microns. Gold determination was via standard 30-gram fire-assay analysis with atomic absorption spectroscopy ("AAS") finish, in addition to 51 element ICP-MS. Samples returning greater than 10 g/t Au are subject to gravimetric finish. Gold values returning greater than 0.1 g/t Au are also subject to leach analysis where the sample is treated with a 0.25% NaCN solution and rolled for an hour. An aliquot of the final leach solution is then centrifuged and analyzed by AAS.

As operator at Kinsley Mountain, New Placer Dome follows industry standard procedures for the work carried out the Project, with a quality assurance/quality control ("QA/QC") program. Blank, duplicate and standard samples were inserted into the sample sequence sent to the laboratory for analysis. New Placer Dome detected no significant QA/QC issues during review of the data. Nevada Sunrise is not aware of any drilling, sampling, recovery or other factors that could materially affect the accuracy or reliability of the data referred to herein.

Qualified Person

The scientific and technical information contained in this news release has been reviewed and approved by Robert M. Allender, Jr., CPG, RG, SME and a Qualified Person for Nevada Sunrise as defined in National Instrument 43-101 – *Standards of Disclosure for Mineral Projects*. Mr. Allender has examined the information provided by New Placer Dome, which includes his review of the sampling, analytical and test data and procedures underlying the information and opinions contained herein.

About Nevada Sunrise

Nevada Sunrise is a junior mineral exploration company with a strong technical team based in Vancouver, BC, Canada, that holds interests in gold, copper, cobalt and lithium exploration projects located in the State of Nevada, USA.

The Company's key gold asset is a 20.01% interest in a joint venture with New Placer Dome Gold Corp. (TSXV: NGLD) at the Kinsley Mountain Gold Project near Wendover where an extensive drilling program concluded in late November 2020.

Kinsley Mountain is a Carlin-style gold project hosting a National Instrument 43-101 compliant gold resource consisting of 418,000 indicated ounces of gold grading 2.63 g/t gold (4.95 million tonnes), and 117,000 inferred ounces of gold averaging 1.51 g/t gold (2.44 million tonnes), at cut-off grades ranging from 0.2 to 2.0 g/t gold¹.

¹ Technical Report and updated estimate of mineral resources on the Kinsley Project, Elko County, Nevada, U.S.A., effective January 15, 2020 and prepared by Michael M. Gustin, Ph.D., CPG, Moira Smith, Ph.D., P.Geo. and Gary L. Simmons, MMSA under New Placer Dome Gold Corp.'s Issuer Profile on SEDAR (www.sedar.com).

Nevada Sunrise has right to earn a 100% interest in the Coronado VMS Project, located approximately 48 kilometers (30 miles) southeast of Winnemucca. The Company owns a 15% interest in the historic Lovelock Cobalt Mine and the Treasure Box copper properties, each located approximately 150 kilometers (100 miles) east of Reno, with Global Energy Metals Corp. (TSXV: GEMC) holding an 85% participating interest.

Nevada Sunrise owns 100% interests in the Jackson Wash and Gemini lithium projects, both of which are located in Esmeralda County. The Company owns Nevada water right Permit 44411, located within the Clayton Valley basin near Silver Peak, Nevada, and water permit 86863, located in the Lida Valley basin, near Lida, Nevada.

For Further Information Contact:

Warren Stanyer President and Chief Executive Officer

Telephone: (604) 428-8028 Facsimile: (604) 684-9365

email: warrenstanyer@nevadasunrise.ca

FORWARD LOOKING STATEMENTS

This release may contain forward-looking statements. Forward looking statements are statements that are not historical facts and are generally, but not always, identified by the words "expects", "plans", "anticipates", "believes", "intends", "estimates", "projects", "potential" and similar expressions, or that events or conditions "will", "would", "may", "could" or "should" occur and include disclosure of anticipated exploration activities. Although the Company believes the expectations expressed in such forward-looking statements are based on reasonable assumptions, such statements are not guarantees of future performance and actual results may differ materially from those in forward looking statements. Forward-looking statements are based on the beliefs, estimates and opinions of the Company's management on the date such statements were made. The Company expressly disclaims any intention or obligation to update or revise any forward-looking statements whether as a result of new information, future events or otherwise.

Such factors include, among others, risks related to the interpretation and actual results of historical production at Kinsley Mountain, reliance on technical information provided by third parties on any of our exploration properties, including access to historical information on the Kinsley Mountain property as well as specific historical data associated with drill results from the property, information received from New Placer Dome Gold Corp., current exploration and

development activities; changes in project parameters as plans continue to be refined; current economic conditions; future prices of commodities; possible variations in grade or recovery rates; failure of equipment or processes to operate as anticipated; the failure of contracted parties to perform; failure of New Placer Dome Gold Corp. to complete anticipated work programs; labor disputes and other risks of the mining industry; delays in obtaining governmental approvals, financing or in the completion of exploration, as well as those factors discussed in the section entitled "Risk Factors" in the Company's Management Discussion and Analysis for the Three Months ended December 31, 2020, which is available under Company's SEDAR profile at www.sedar.com.

Although Nevada Sunrise has attempted to identify important factors that could cause actual actions, events or results to differ materially from those described in forward-looking information, there may be other factors that cause actions, events or results not to be as anticipated, estimated or intended. There can be no assurance that such information will prove to be accurate as actual results and future events could differ materially from those anticipated in such statements. Nevada Sunrise disclaims any intention or obligation to update or revise any forward-looking information, whether as a result of new information, future events or otherwise. Accordingly, readers should not place undue reliance on forward-looking information.

Neither TSX Venture Exchange nor its Regulation Services Provider (as that term is defined in the policies of TSX Venture Exchange) accepts responsibility for the adequacy or accuracy of this release. The securities of Nevada Sunrise Gold Corporation have not been registered under the United States Securities Act of 1933, as amended, and may not be offered or sold within the United States or to the account or benefit of any U.S. person.